# Master plan of the territory, adjacent to the stadium Samara-Arena

IND ARCHITECTS UNSTUDIO









# What is the new type of the city?

The world is transforming

#### Territory today

# 96%

# Time of the year the territory isn't involved

# 82%

#### Territories — wasteland











No high quality and diverse infrastructure

Χ

No complete programs in the territory

Χ

No transport and pedestrian connections with the city



# Local values

Landscape enveloping territory is the most valuable resource. The city center doesn't have it.


ATT







# Well-being is the new norm




Traditional spot development

IND ARCHITECTS UNSTUDIO





#### Benefits our concept:



+ Complexity + Efficiency

+ Founded on values

+ Oriented for everyone

# People are the main value, and they want changes

80 %

Nature

23% Against deforestation

. . . . . . . . . . . .

of the Territories have a high potential for development

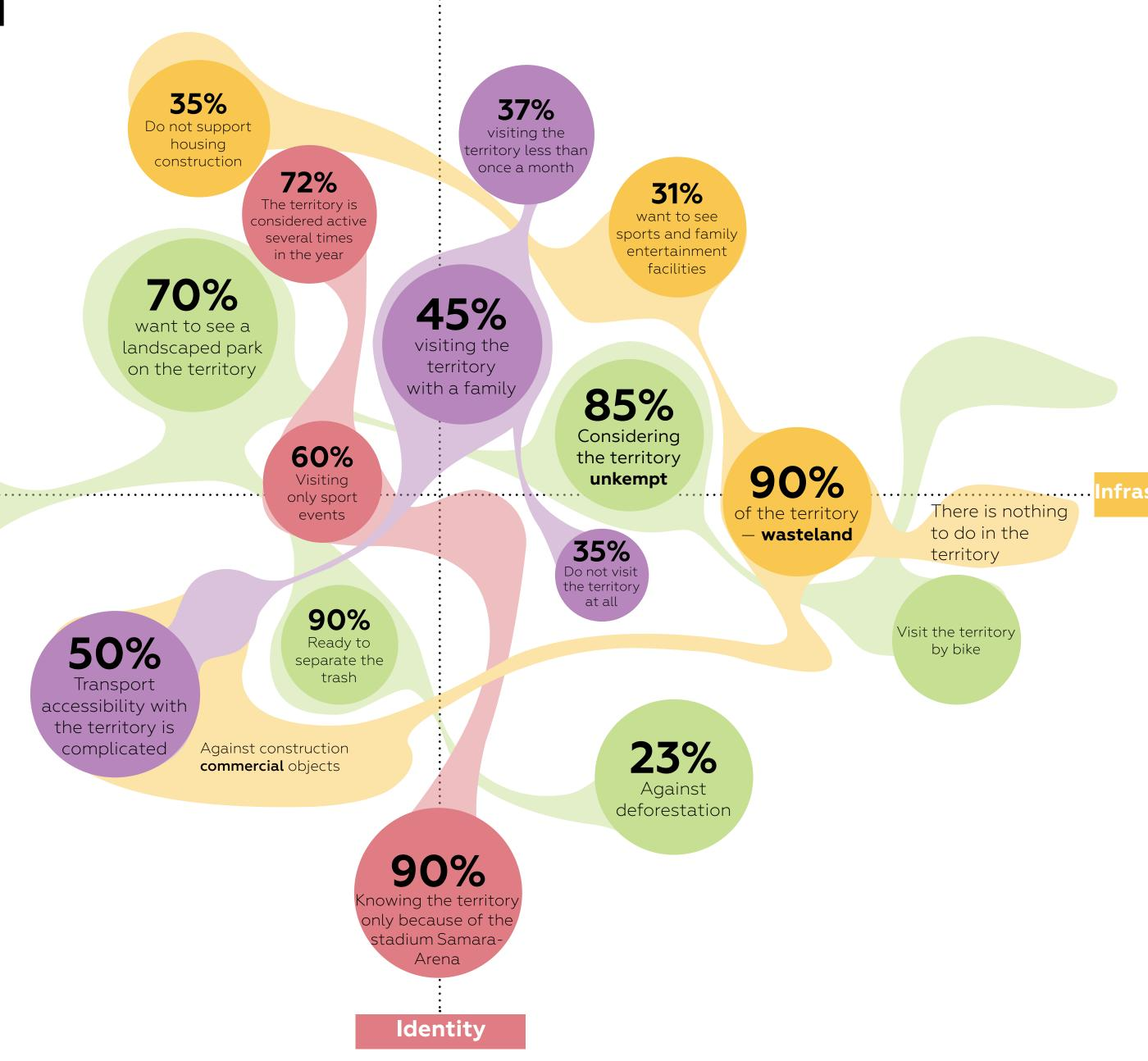
90 % of the Population is interested in the development of the territory





50% Transport accessibility with the territory is complicated





Infrastructure

# New format of life:

Adaptive Flexible Active Saturated

### Be:

Knowing In the shape Observant Curious Responsive



# **3 forests form** 4 key areas

#### Samara-Arena is the core of the territory

#### New centers of attraction

# Acomplete life program











Do

#### Make



Territory of opportunities

Center for New Economy, knowledge and innovation

> Social capital and quality of life

> > CENTER OF WELL-BEING



#### Твоя Арена: ИГРАЙ ИЗУЧАЙ СОЗДАВАЙ ТВОРИ



# MPAMI (

## PLAY!

PLAY.






#### Comfortable environment

Mixed zoning



## Principles of well-being



Availability and new connections

Local Identity



# Comfortable environment

Saving nature in the city The Center of wellbeing and comfort




#### Samara forest park

Dubki park

#### Samara-Arena park





# Mixed zoning:


#### Activating the territory

#### Activity center







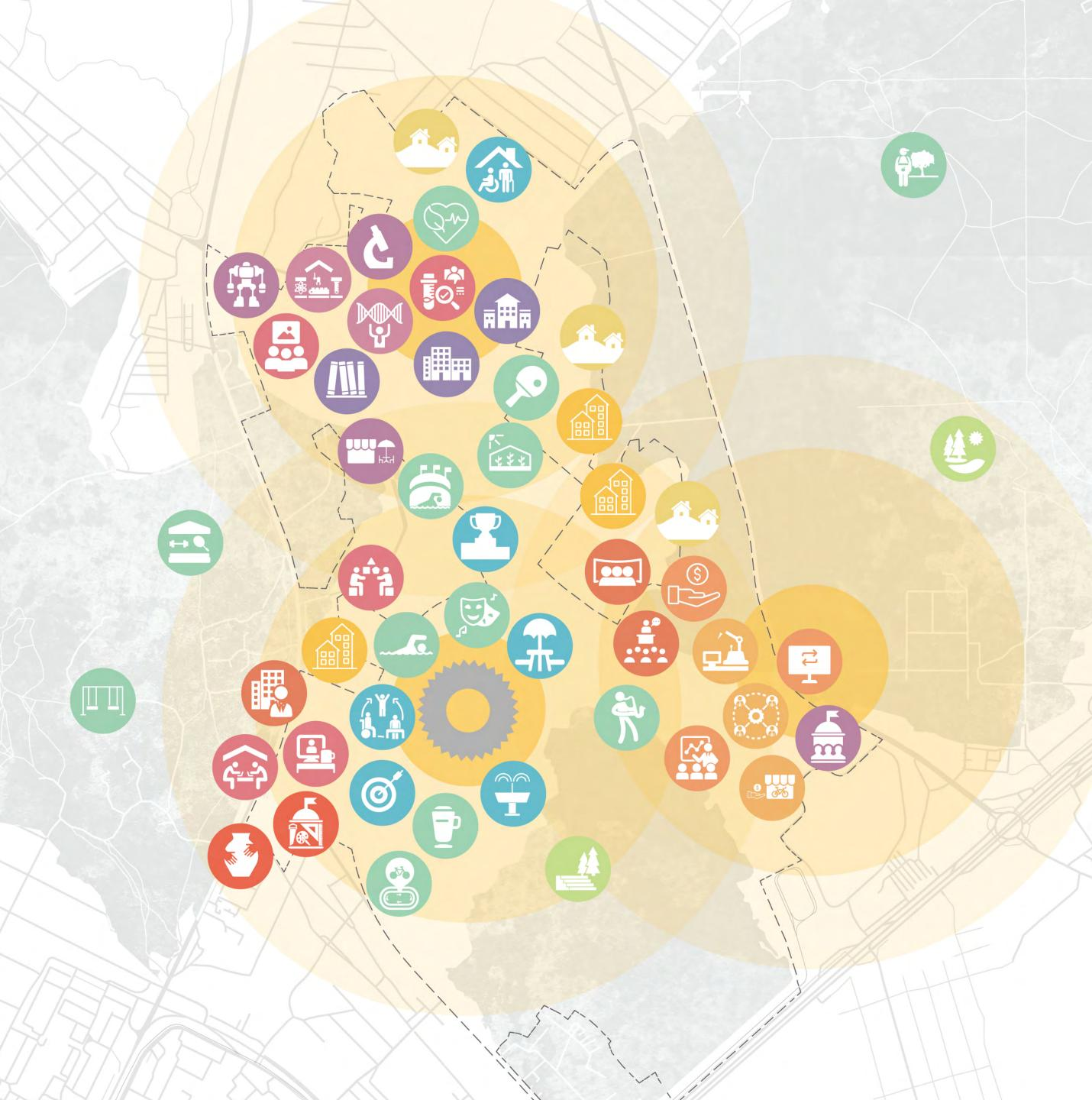



# Mixed zoning:

The strategy of the 20-minute city

# All necessary functions within walking distance







# Availability:

#### **Develop connections** and permeability

#### **Center of attraction**






network of new green routes

connections with Democraticheskaya st.

> connections with Tashkentskaya st.





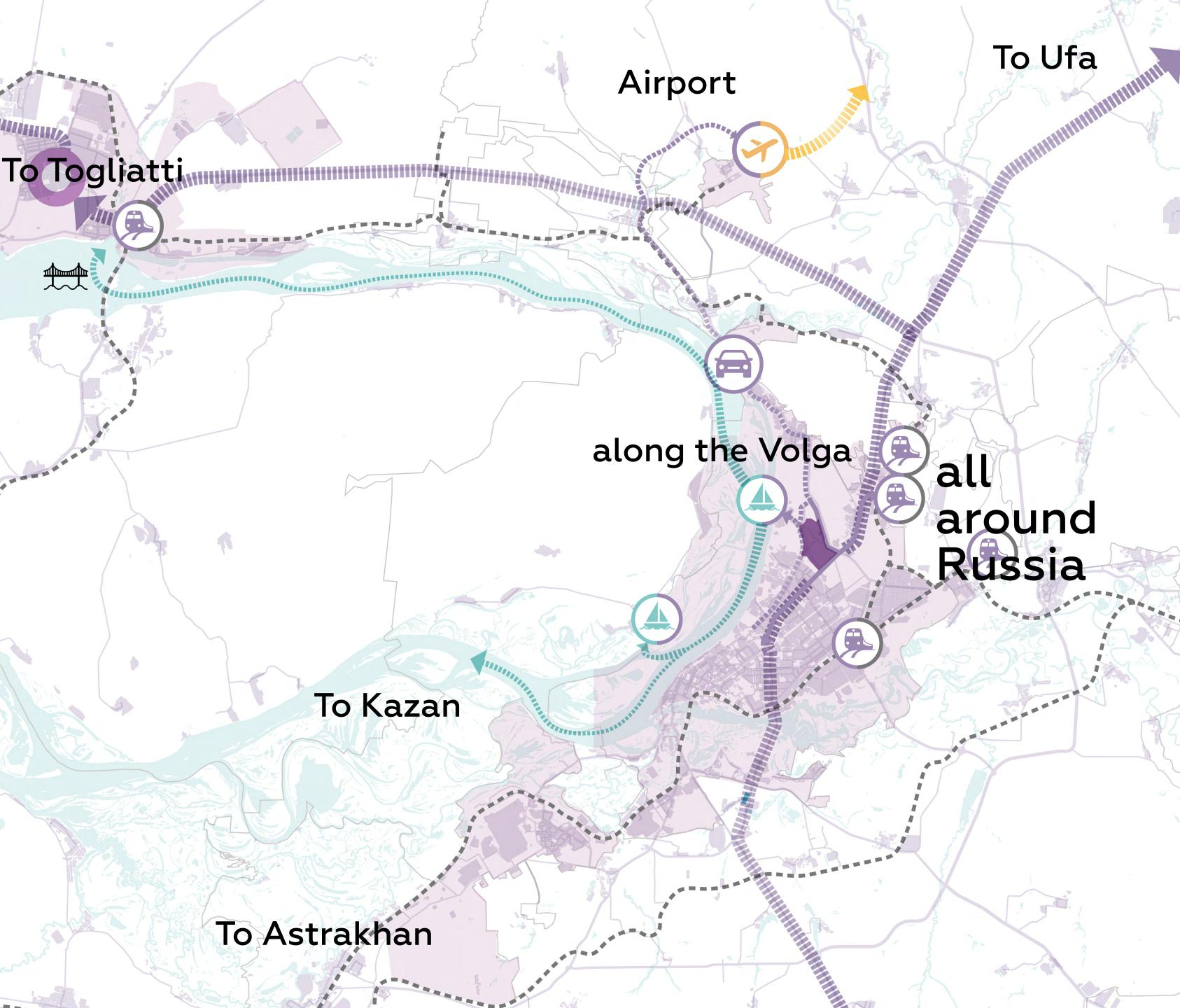
# New connections:


#### Develop neighborly cooperation

Agglomeration center



SPECTR





# Local Identity

#### Create a unique brand

#### The new face of the territory





Scientific educational center

**Expo Center** 

**Museum of Sports** and biotechnologies

**Concert Hall** 

Creative industries Center

**Business** quarter

Adaptive physical education Center








The Arena is the core of the territory. deological and formal center


Play















# Multifunctional sports complex

Paralympic Training Center

New technologies and materials testing Center

Center for adaptive physical education





24 sports 6 outdoor sports grounds 1 300 m running track



# At the intersection of innovation, biotechnology and sports



Research, educational and scientific center









# THINK ABOUT THINGS DIFFERENTER



# Scientific educational center, Scientific campus

Unique directions: Biomedicine and Robotics High-tech materials

School for gifted children Research laboratories Technopark





3,000 jobs in the tech industry Increasing the productivity of companies Commercialization of developments



# **Expo Center**

#### Rich business program

#### Full cycle of exhibition services

#### International activities

20,000 people maximum capacity





#### 3,800 m2 exhibition area




Center for life, commercial and business activity

COBIC

STURM















# **Business quarter**

Transfer of administrative institutions from the center

Launching of the business activity

**Placement of branches** of large companies



5,750 new jobs 46,000 m2 rental area 29,500 m2 government department area



# 3 types of residential buildings



#### Mid-rise

We create a new unique format of supply in the housing market


80% of the population of new territorial entities are provided with specialized workplaces within the projected area



#### Low-rise

#### Cottages and townhouses

# **3 types of rental housing**





#### Hotels at significant sites

2,500 people from the region can reside on a temporary basis

IND ARCHITECTS UNSTUDIO



Coliving at Scientific educational center and technopark

Apartments

# **Private Sector Design Code**



Saving of the existing development around the competition territory will provide independent modernization of the site due to qualitative changes in the area around







## Social infrastructure



#### **Boarding house** for the elderly

#### **General School**

#### Kindergarten








# Center for Creative Economy: hundreds of new businesses













# Repurposing of existing hangars





#### Trampoline center



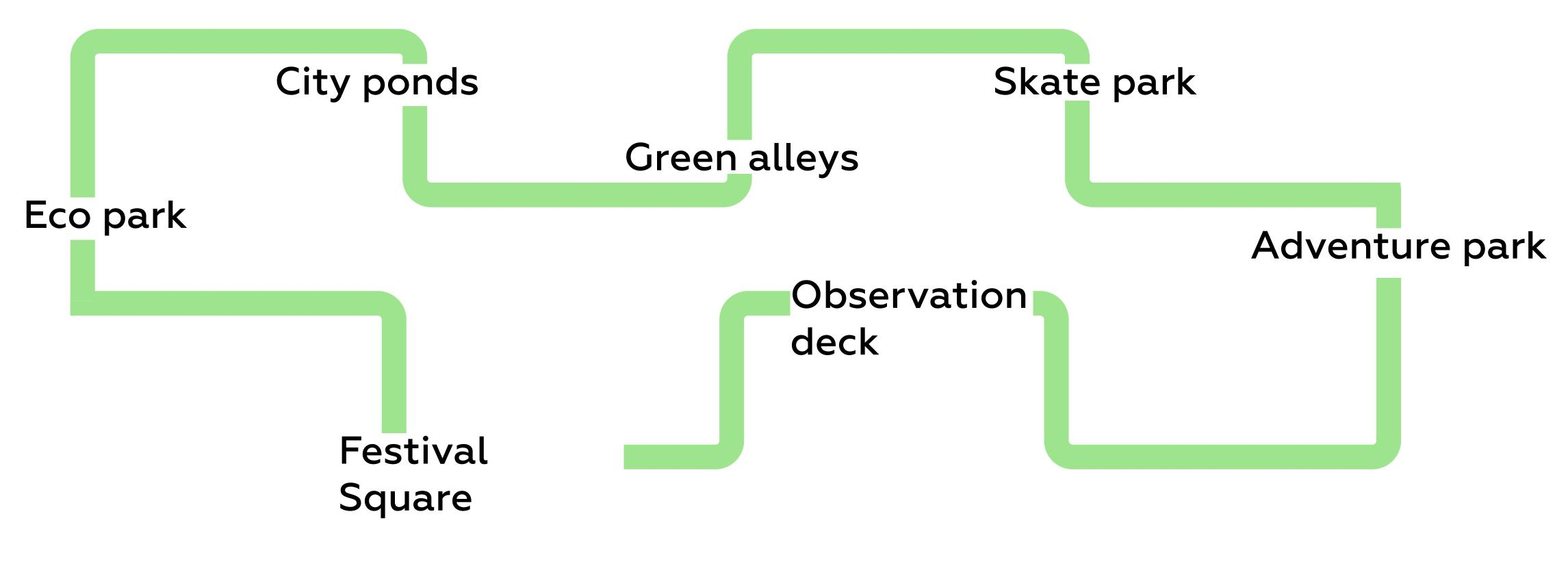



Kart racing

#### **Center of creative** industries

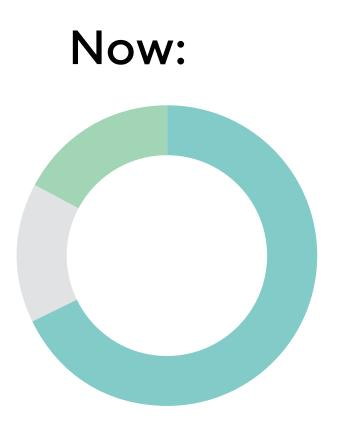


# A network of green public spaces unites the territory





# Sociocultural programming





Other

#### Lack of events

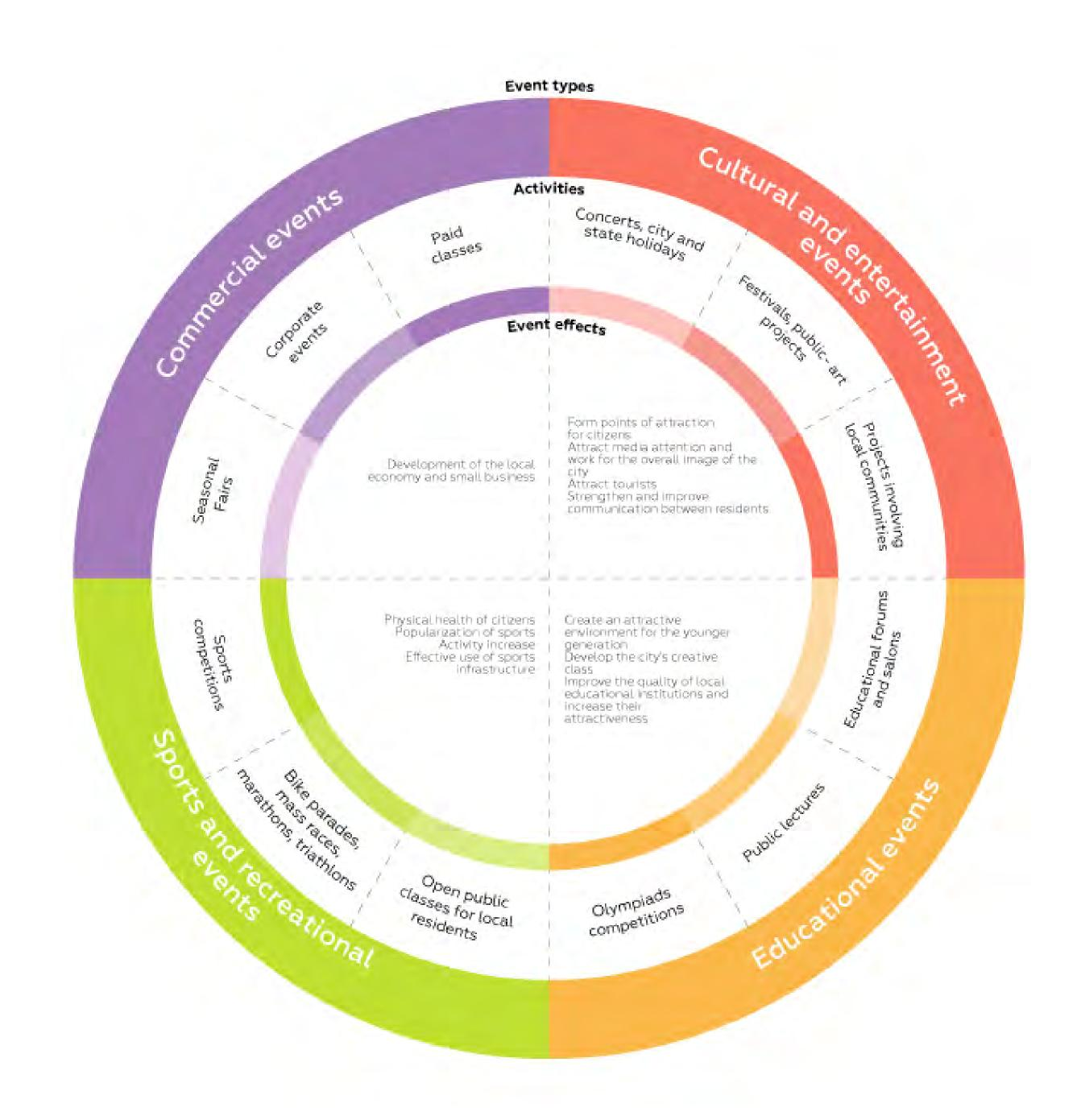
After:



- Commercial events
- Cultural and entertainment events
- Educational events
- Sport events

### Variety of activities and high attendance





# Usage scheme

**Events:** 



Educational







**30** min long walks

20 min a weekend route

10 min everyday using





КИТАЙСКИЙ НОВЫЙ ГОД

26.09-03.10 большой/ ФЕСТИВАЛЬ ДЖАЗА **B** CAMAPE



# Walking routes Network

1. Everyday route

2.9 km 🞊 40 min 💰 8 min

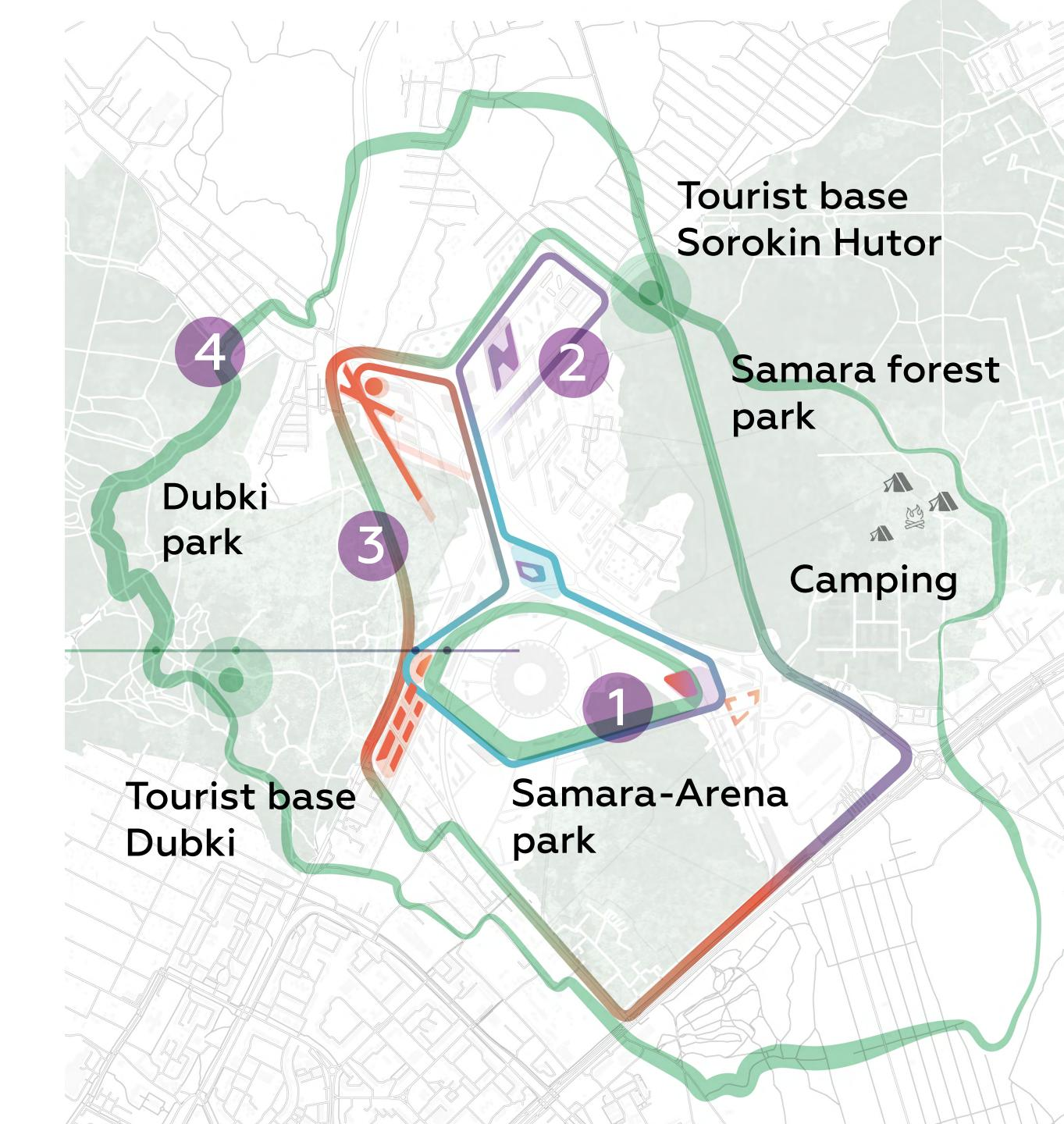
## 2. Cultural route

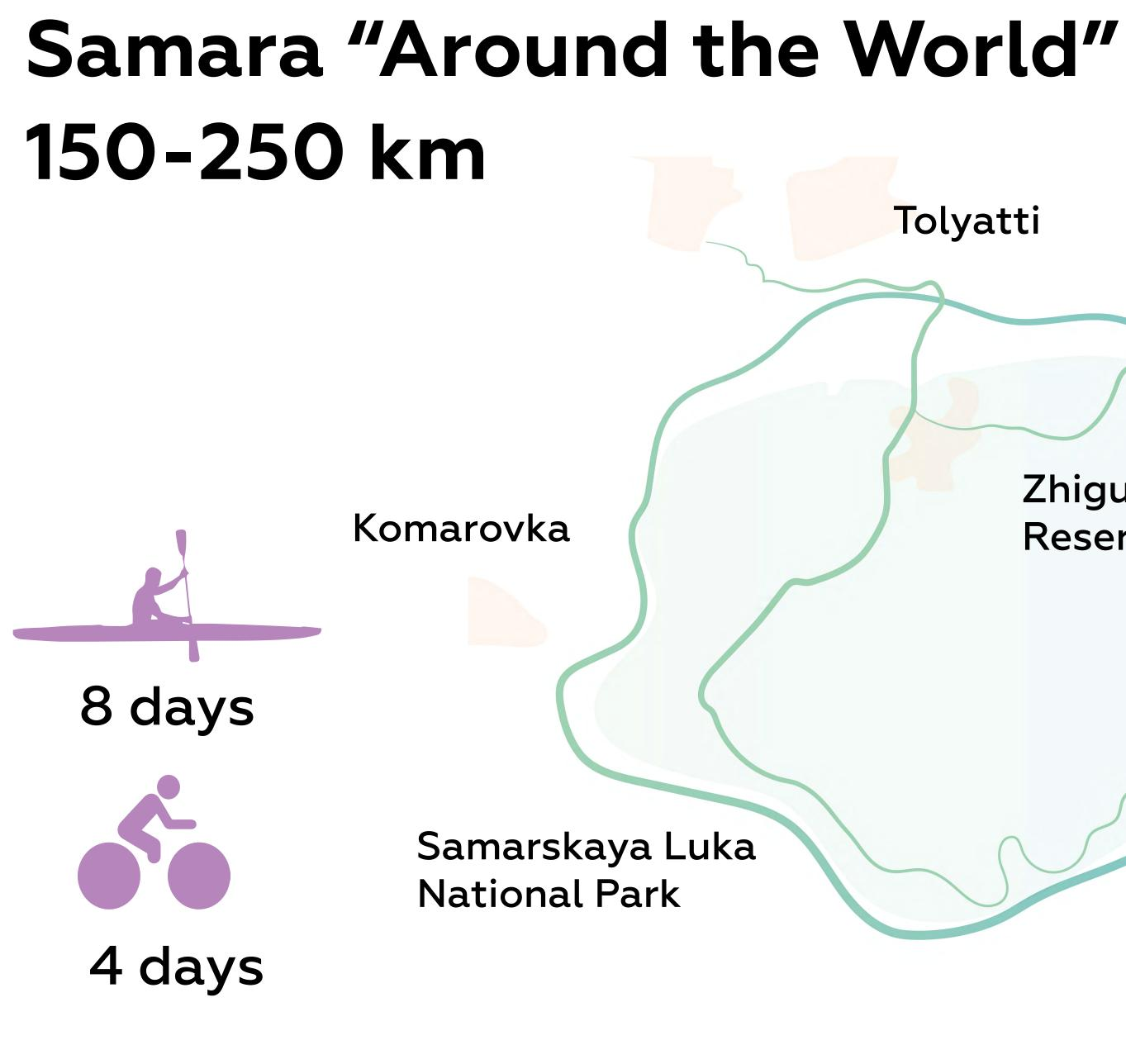
8.5 km 🕅 2 h 🕺 35 min

### **3. Multipurpose route 10 km** 2,5 h 45 min

**4. Green zone** 16 km № 4 h 15 min







Zhiguli Nature Reserve







# Critical mass for the future center agglomeration



Comfortable environment



Mixed zoning



Availability and new connections



Local Identity





# Masterplan

#### LEARN

- 1. Boarding house for elderly people
- 2. Temporary housing for students and specialists
- 3. School for gifted children
- 4. Innovation and educational campus
- 5. Eco House pavilions
- 6. EXPO center
- 7. Hotel at the EXPO center
- 8. Kindergarten
- 9. General school

#### MAKE

10. Center for Creative Industries / Info center / Trampoline center / Kart racing

11. Dom RF

#### PLAY

- 12. Rehabilitation training center
- 13. Extreme park
- 14. Equipment rental
- 15. Adventure park
- 16. Summer cinema
- 17. Beach Sports Center
- 18. City pond

#### DO

- 19. Business park
- 20. Congress / Concert Hall
- 21. Hotel
- 22. Local government
- 23. Museum of Sports and Biotechnology
- 24. Residential development
- 25. Transport hub
- 26. Samara-Arena parking







# **3 stages of realization**

Short term projects

Medium-term projects

First victories and revitalization of the territory

Territory development and creation of landmark objects

2020-2022

2023-2025 and 2026-2030









### Long term projects

A look into the future

2030



# **3 types of financing**

### Investment projects

- Congress hall
- Business park
- Technopark
- Boarding house for the elderly
- Hotels
- •Housing
- •Retail

- Creative cluster
- •Service enterprises (seasonal)
- •Sports equipment rental
- Venues for events

## Payback projects

## Budget / off-budget financing

- School / boarding school for gifted children
- Center for Adaptive Physical Culture and Sports
- Outdoor sports grounds
- Landscaping
- Running and bike routes
- Park



